ROAD CLOSURE FOR HEADLAND PARK, POINT LOOKOUT, NSI

Objective Reference: A1975740

Attachment: Kennedy Dr & East Coast Road, NSI -

Proposed Road Closure Extents & Planning

**Overlays** 

Authorising Officer: Gary Soutar

**General Manager Infrastructure & Operations** 

Responsible Officer: Lex Smith

**Group Manager City Spaces** 

Report Author: Claire Hardy

**Landscape Architect** 

#### **PURPOSE**

That Council makes application to the State Government under Section 99 of the Land Act 1994 for the permanent closure of a portion of Kennedy Drive and East Coast Road adjacent to Headland Park, Point Lookout, North Stradbroke Island (NSI). That the land from this road closure be amalgamated into Lot 1 AP5382 and declared a Reserve for Park and Recreation purposes with Council accepting trusteeship of this land.

Completing the above will allow Council to upgrade the Headland Park public amenities building to increase the capacity to service the Point Lookout community and enhance the visitor experience.

#### **BACKGROUND**

The portions of Kennedy Drive and East Coast Road where they adjoin Headland Park contain park infrastructure and currently perform park functions associated with the open space zoning under the current Redlands Planning Scheme.

The permanent road closure will formalise the current function of this land for parkland and public amenities. The land does not function for traffic purposes.

Lot 1 AP5382 is currently unallocated state land which contains park infrastructure and is zoned open space under the current Redlands Planning Scheme. Allocating this land as a Reserve for Park and Recreation purposes would formalise the current function this land.

### **ISSUES**

## Capacity issues

In 2012 Council undertook the demolition of the Headland Park and Captain Cook amenities at Point Lookout. These buildings were replaced with the current Headland Park amenities building which has three all abilities cubicles and a urinal. This has resulted in a significant reduction to the total number of public toilets available for use by the community and visitors to Point Lookout.

Through the community consultation undertaken for the Point Lookout coastal walk, it has been identified that there is strong community support to increase the number of public toilets at Point Lookout.

Council would like to construct, under the Gorge Walk trail head lookout project, an extension on the northern side of the building to increase the total estimated number of cubicles to 14.

# Location of public amenities

The public amenities building at Point Lookout straddles the property boundary between Lot 1 AP5382 and the road reserve – refer attachment.

To undertake the construction Council is required to permanently close of a portion of Kennedy Drive and East Coast Road adjacent to Headland Park, Point Lookout, NSI and to declare this land as a reserve for park and recreation purposes.

# Road is not the appropriate land tenure

The current land tenure of "road" is not suitable for the land identified as it services and functions as part of Headland Park.

Council are not proposing to undertake the amalgamation with the adjoining Lot 48 on SP207831 (formerly Lot 48 on SL12352) within this road closure process.

Council will be required to obtain a Native Title Impact determination for the road closure.

## Native Title

Native Title is a form of land title that recognises the unique ties that the Quandamooka People have to the lands of North Stradbroke Island, Peel Island, Goat Island, Bird Island, Stingaree Island, Crab Island and the surrounding waters of Moreton Bay. The Native Title Consent determinations were made by the by the Federal Court in 1995 and 1999 and recognises the Quandamooka People's rights to:

- live and be present on the determination areas
- conduct traditional ceremonies
- take, use, share and exchange traditional natural resources
- conduct burial rites, teach about the physical and spiritual attributes of the area
- maintain places of importance and areas of significance.

Native Title is protected by the *Native Title Act 1993* the purpose of which is "to provide a national system for the recognition and protection of native title and for its co-existence with the national land management system".

Redland City Council's Indigenous Land Use Agreement (ILUA) with the Quandamooka People sets out broad principles and mechanisms for how the parties work together and meet responsibilities for mutual benefits.

Native Title Determination is by an application to QYAC based on the agreed process outlined in the ILUA.

## Application to the state to permanently close the road

The process for permanently closing the road is by way of an application to the State Government to have the road closed under the provisions of the *Land Act*. Once Council's application is received, the state process involves a public consultation process to ensure that no persons are disadvantaged by the road closure.

# Amalgamation with existing reserve for environmental purposes

Where road closures are normally undertaken the resultant land needs to be allocated a new tenure. The options would be for Council to acquire the land as freehold or propose that the land simply be amalgamated into the adjoining Lot 1 AP5382 and this parcel of land be declared as a reserve for park and recreation purposes. This is the preferred option as there is no capital expenditure required to undertake the road closure, amalgamation and declaration.

### STRATEGIC IMPLICATIONS

### Legislative Requirements

The permanent road closures will be undertaken by the State Government under the provisions of the *Land Act* on application from Council.

Under section 99 of the *Land Act 1994*, Council may make application to permanently close part of Kennedy Drive and East Coast Road, Point Lookout, NSI to the Department of Natural Resources and Mines (DNRM). As part of the *Land Act* road closure process, both road portions can be amalgamated with the adjoining Lot 1 AP5382 and this lot declared a reserve for park and recreation purposes.

It should be noted that the process of permanent road closure, tenure change and amalgamation can take several years to be completed.

# **Risk Management**

The application for road closure has no risks associated with it at this stage. Any concerns that may arise from the community will be dealt with through the public consultation phase.

## **Financial**

It is estimated that the financial cost for undertaking the above actions is unlikely to exceed The other cost will be advertising of road closure under section 915 of the *Local Government Act*.

The area will need to be re-surveyed at a cost of approximately

There are no additional maintenance costs to Council as the land is and will continue to be managed as part of the existing Headland Park Reserve.

# **People**

The community and visitors will benefit from the road closure as this will allow Council to increase the capacity of the existing Public Amenities at Headland Park. This will address community concerns raised in the Point Lookout Coastal Walk Community Engagement regarding the capacity of the existing Public Amenities.

#### **Environmental**

There are no negative impacts to the environment.

#### Social

There are significant social benefits by formalising the tenure of this land into a reserve for park and recreation purposes. It will allow Council to increase the capacity of the public amenities block at Headland Park to address:

- community concerns;
- capacity issues particularly at major events such as the Quandamooka Festival and school holidays.

# Alignment with Council's Policy and Plans

## **CONSULTATION**

Comments after consultation with the following have been taken into consideration in the preparation of this report.

- Group Manager City Spaces;
- Design Services Manager;
- Survey Services Manager;
- General Counsel.
- QYAC

### **QYAC Comments**

QYAC has no objection to the road closure at Headland Park; however, the closure of the road will have a Native Title impact.

This will require Council to undertake the process for Native Title determination as outlined in the above section Native Title.

#### **OPTIONS**

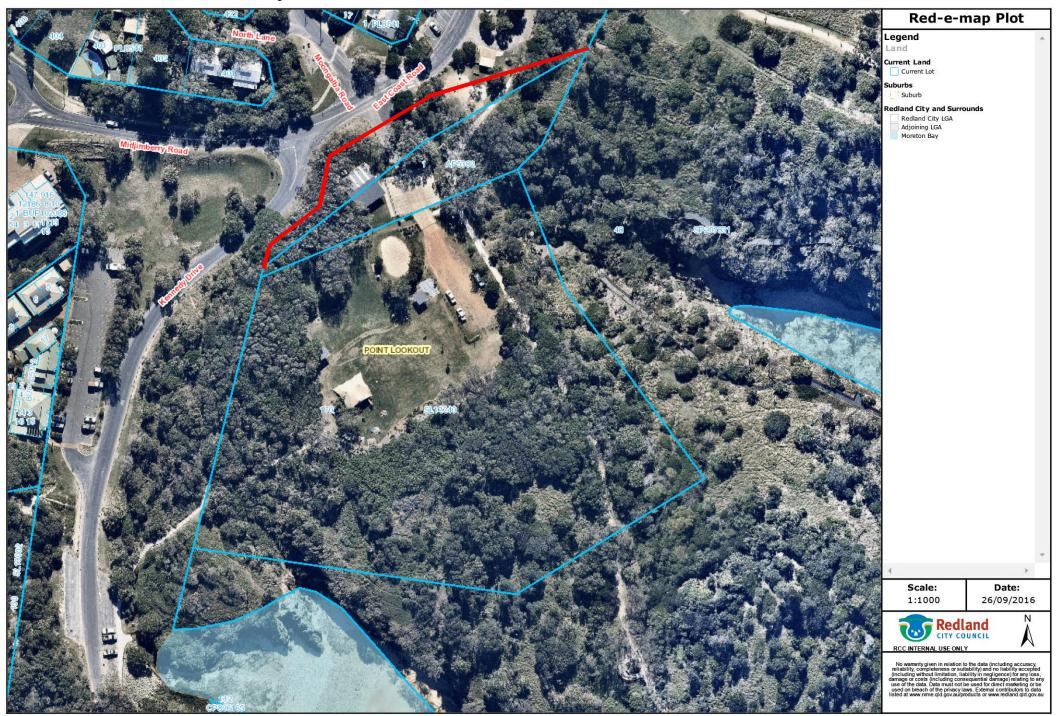
That Council resolves as follows:

- To make an application to the State Government, under the provisions of section 99 of the Land Act 1994 to permanently close portions of Kennedy Drive and East Coast Road Point Lookout, NSI;
- b) That the land from these road closures be amalgamated into the adjoining Lot 1 AP5382 and declared a reserve for park and recreation purposes with Council accepting trusteeship of this land;
- c) Delegate authority to the Chief Executive Officer under s.257(1)(b) of the *Local Government Act 2009* to negotiate, make, vary, discharge and sign all relevant documentation associated with the road closures and amalgamation.
- 2. That Council resolves to take no further action in relation to the permanent road closures of Kennedy Drive and East Coast Road, Point Lookout, NSI.

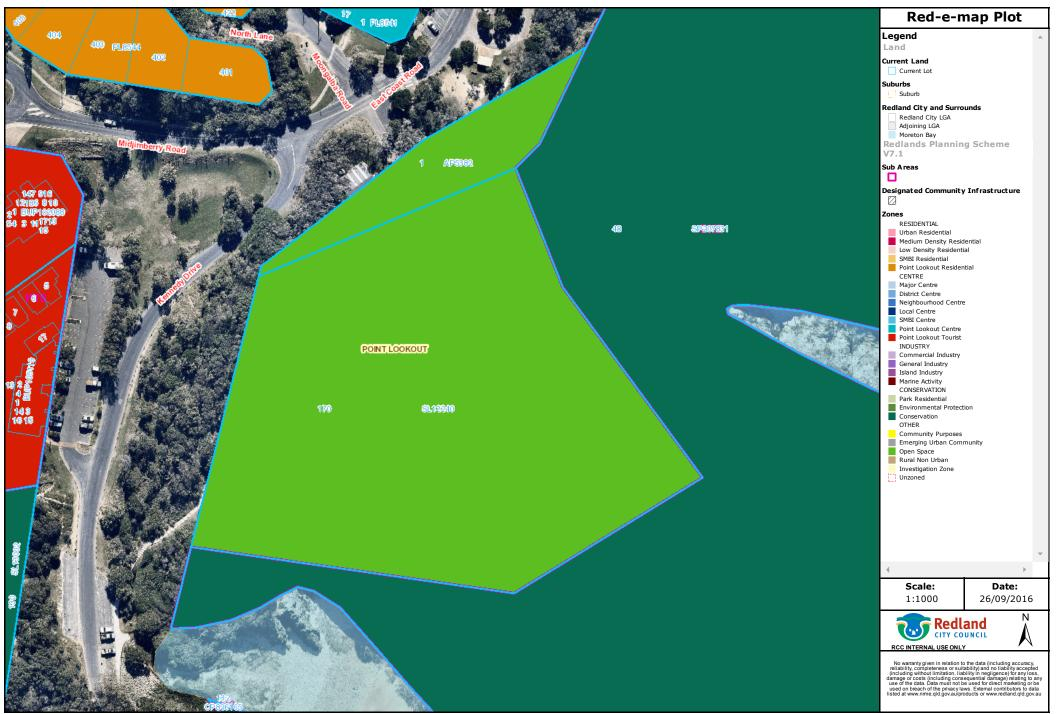
## OFFICER'S RECOMMENDATION

### That Council resolves as follows:

- To make an application to the State Government, under the provisions of section 99 of the Land Act 1994 to permanently close portions of Kennedy Drive and East Coast Road Point Lookout, North Stradbroke Island;
- 2. That the land from these road closures be amalgamated into the adjoining Lot 1 AP5382 and declared a reserve for park and recreation purposes with Council accepting trusteeship of this land.
- 3. To delegate authority to the Chief Executive Officer under s.257(1)(b) of the *Local Government Act 2009* to negotiate, make, vary, discharge and sign all relevant documentation associated with the road closures and amalgamation.

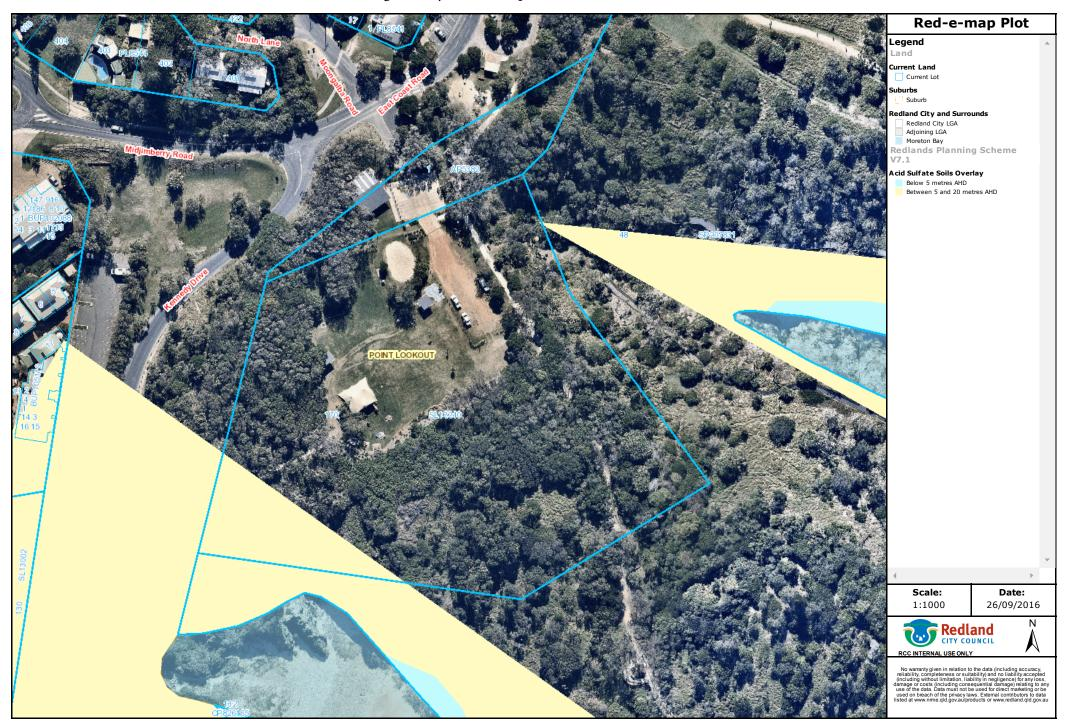


Attachment A - Proposed Road Closure Extents & Planning Overlays

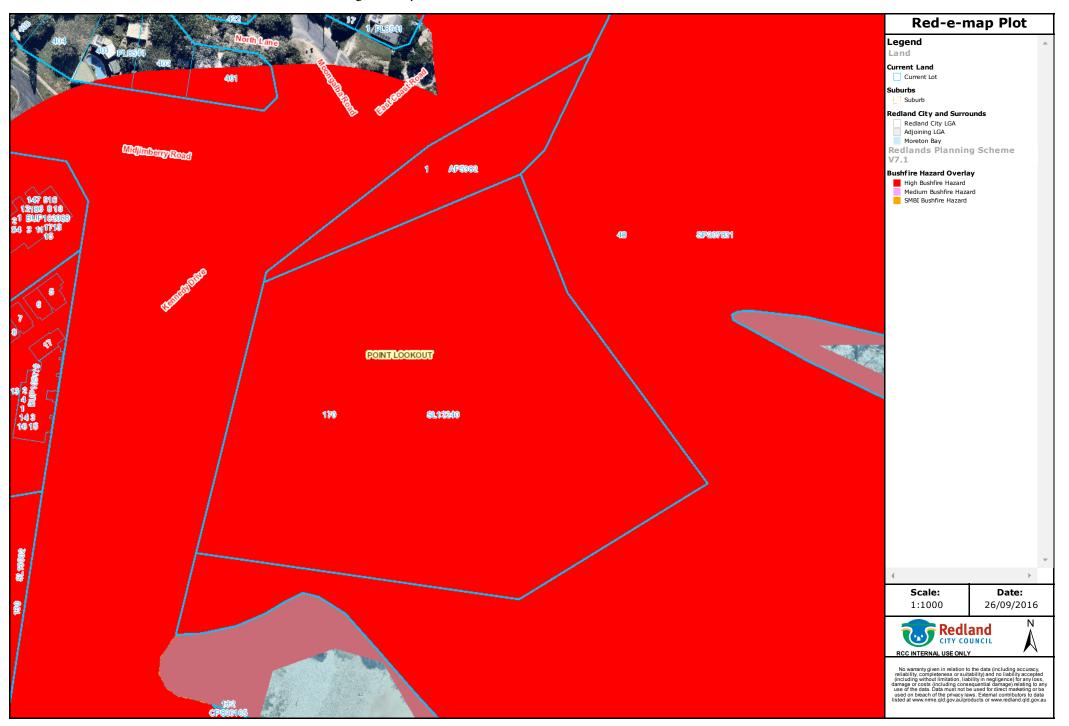


Attachment A - Proposed Road Closure Extents & Planning Overlays



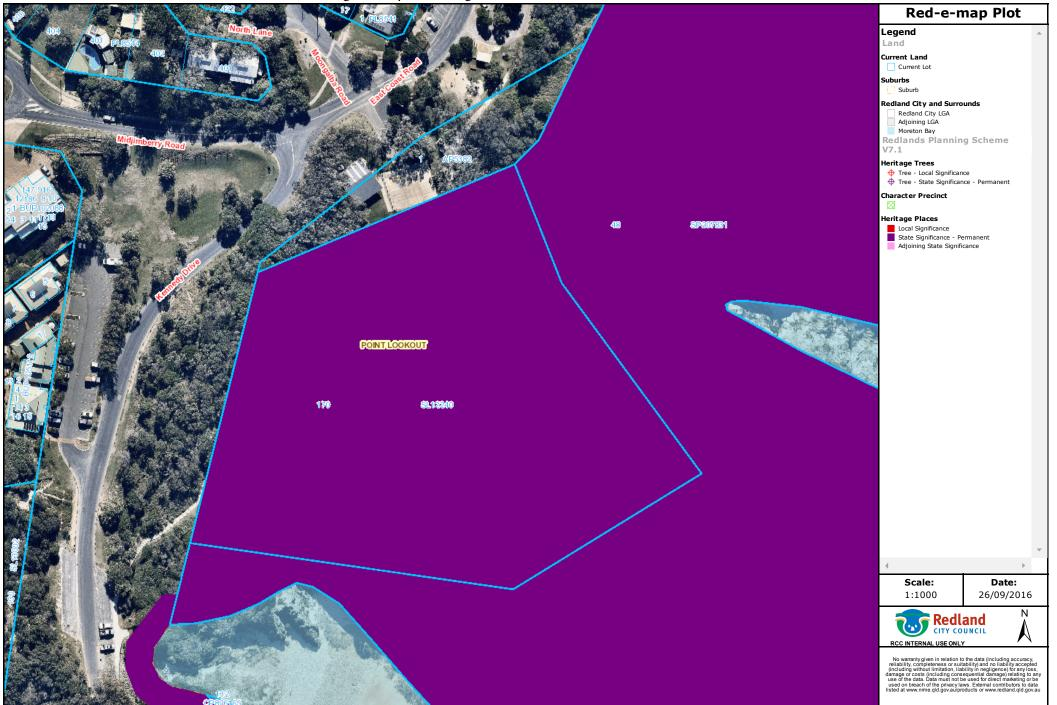


Attachment A - Proposed Road Closure Extents & Planning Overlays



Attachment A - Proposed Road Closure Extents & Planning Overlays

Planning Overlays - Heritage Places



Attachment A - Proposed Road Closure Extents & Planning Overlays

Planning Overlays - Landslide Hazard Red-e-map Plot North Lane Legend Land **Current Land** Current Lot Redland City and Surrounds Redland City LGA Adjoining LGA Moreton Bay Redlands Planning Scheme AP5382 Landslide Hazard Overlay Very High High Medium Low SP207831 Scale: Date: 1:1000 26/09/2016 Redland CITY COUNCIL RCC INTERNAL USE ONLY No warranty given in relation to the data (including accuracy, reliability, completeness or suitability) and no liability accepted (including without limitation, liability in negligence) for any loss, damage or costs (including consequential damage) relating to any use of the data. Data must not be used for direct marketing or be used for wheel or heach of the privacy laws. Exhamal contribution to data listed at www.nme.qid.gov.au/products or www.me.qid.gov.au/products or www.me.qid.gov.gov.au/products or www.me.qid.gov.qid.gov.au/products

Attachment A - Proposed Road Closure Extents & Planning Overlays